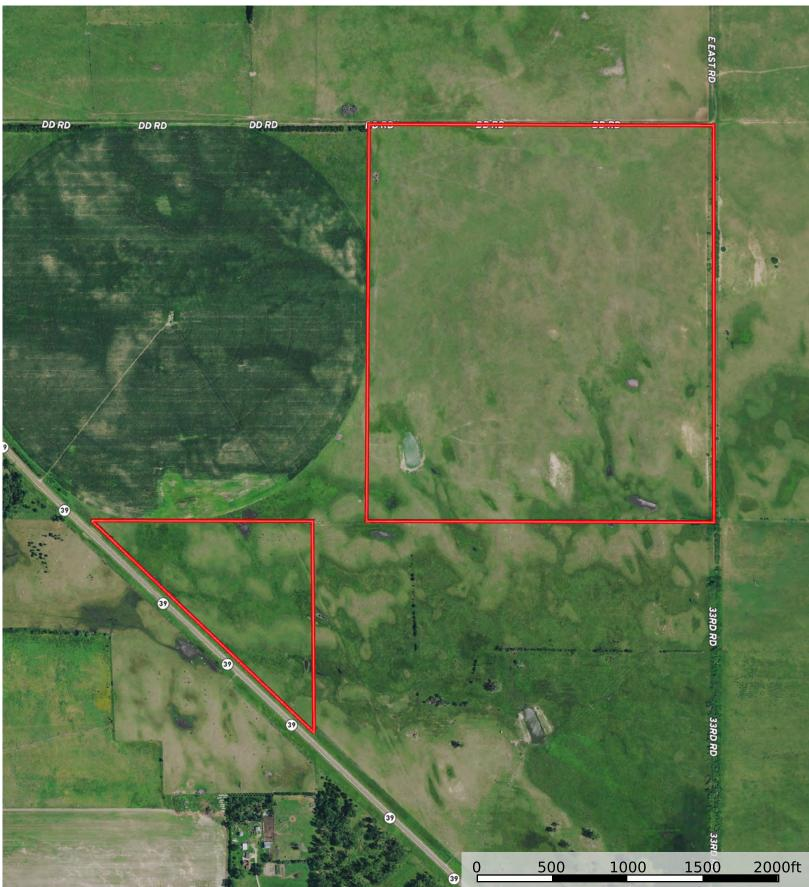
Merrick Co. Farm Merrick County, Nebraska, AC +/-

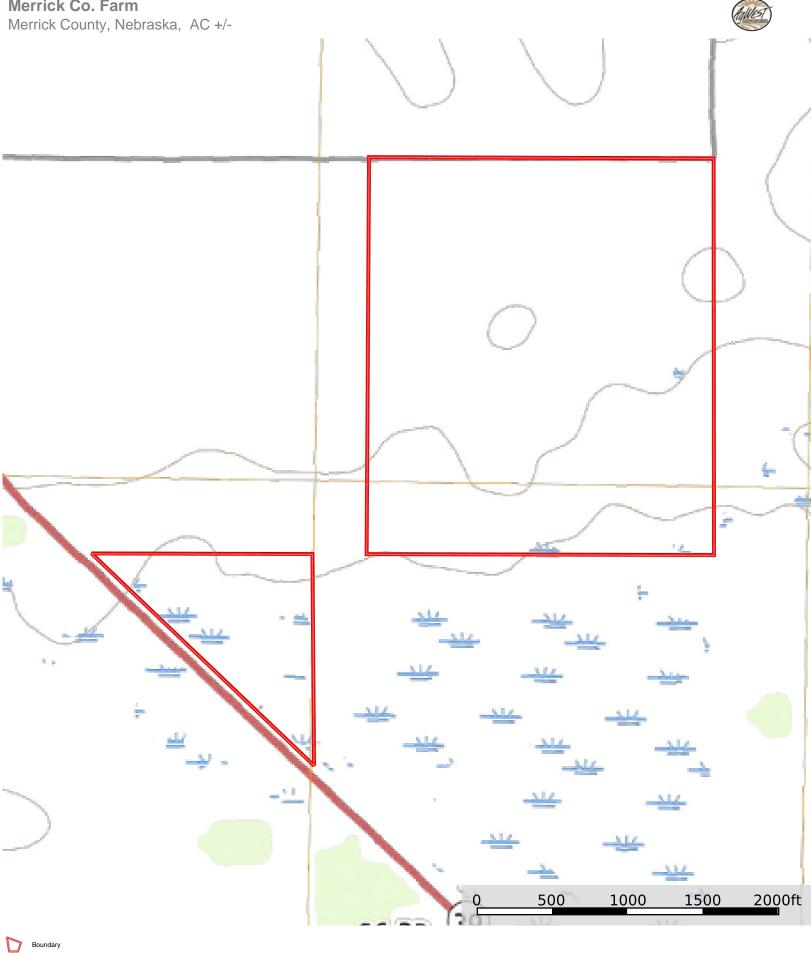






The information contained herein was obtained from sources deemed to be reliable. Land idTM Services makes no warranties or guarantees as to the completeness or accuracy thereof.

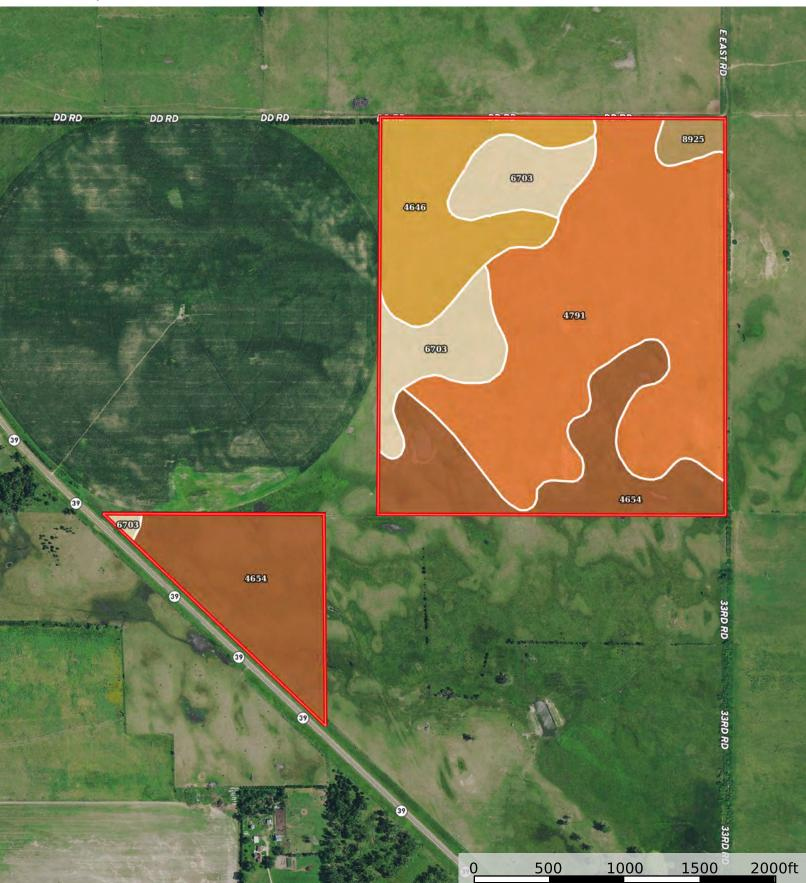
Merrick Co. Farm





Merrick Co. Farm Merrick County, Nebraska, AC +/-







| All Polygons 162.94 ac

SOIL CODE	SOIL DESCRIPTION	ACRES	%	CPI	NCCPI	CAP
4791	Valentine fine sand, 3 to 9 percent slopes	69.13	42.43	0	24	6e
4654	Ipage-Els loamy fine sands, 0 to 3 percent slopes	47.16	28.94	0	33	4e
4646	Ipage loamy fine sand, 0 to 3 percent slopes	23.56	14.46	0	33	4e
6703	Thurman loamy fine sand, 2 to 6 percent slopes	20.33	12.48	0	40	4e
8925	Simeon loamy sand, 0 to 3 percent slopes	2.76	1.69	0	30	6s
TOTALS		162.9 4(*)	100%	-	30.0	4.88

(*) Total acres may differ in the second decimal compared to the sum of each acreage soil. This is due to a round error because we only show the acres of each soil with two decimal.

Boundary 139.23 ac

SOIL CODE	SOIL DESCRIPTION	ACRES	%	CPI	NCCPI	CAP
4791	Valentine fine sand, 3 to 9 percent slopes	69.13	49.65	0	24	6e
4654	Ipage-Els loamy fine sands, 0 to 3 percent slopes	24.03	17.26	0	33	4e
4646	Ipage loamy fine sand, 0 to 3 percent slopes	23.56	16.92	0	33	4e
6703	Thurman loamy fine sand, 2 to 6 percent slopes	19.75	14.19	0	40	4e
8925	Simeon loamy sand, 0 to 3 percent slopes	2.76	1.98	0	30	6s
TOTALS		139.2 3(*)	100%	-	29.46	5.03

(*) Total acres may differ in the second decimal compared to the sum of each acreage soil. This is due to a round error because we only show the acres of each soil with two decimal.

| Boundary 23.71 ac

SOIL CODE	SOIL DESCRIPTION	ACRES	%	CPI	NCCPI	CAP
4654	Ipage-Els loamy fine sands, 0 to 3 percent slopes	23.13	97.55	0	33	4e
6703	Thurman loamy fine sand, 2 to 6 percent slopes	0.58	2.45	0	40	4e
TOTALS		23.71(*)	100%	-	33.17	4.0

(*) Total acres may differ in the second decimal compared to the sum of each acreage soil. This is due to a round error because we only show the acres of each soil with two decimal.

Capability Legend

Increased Limitations and Hazards

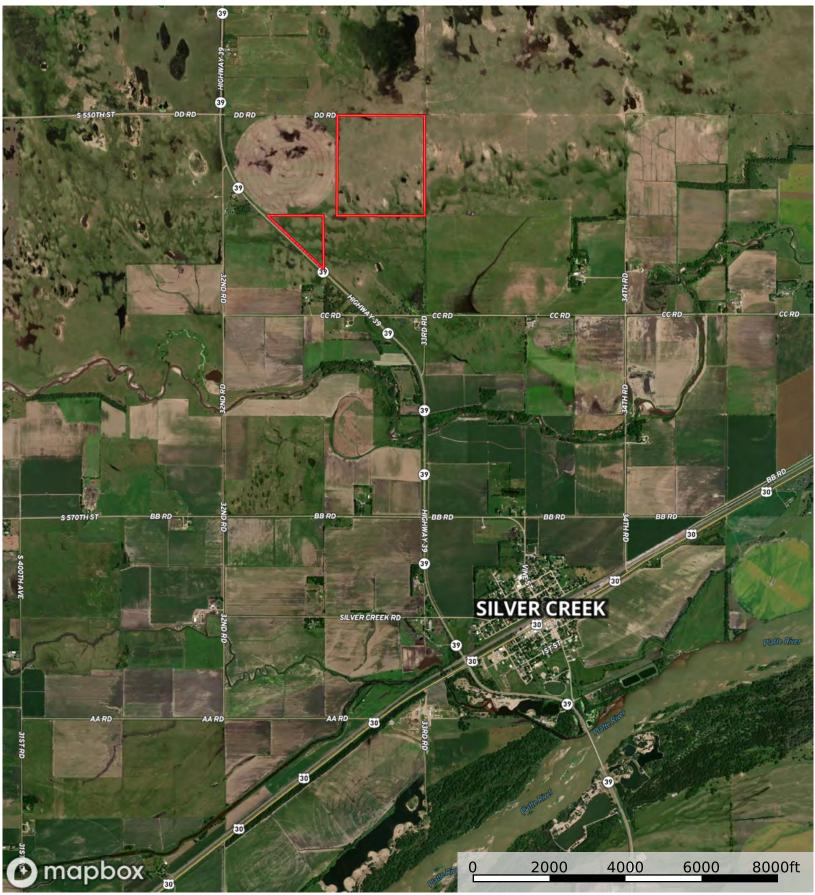
Decreased Adaptability and Freedom of Choice Users

Land, Capability								
	1	2	3	4	5	6	7	8
'Wild Life'								
Forestry								
Limited					+			
Moderate								
Intense			+					
Limited								
Moderate								
Intense								
Very Intense								

- (c) climatic limitations (e) susceptibility to erosion
- (s) soil limitations within the rooting zone (w) excess of water

Merrick Co. Farm Merrick County, Nebraska, AC +/-





Boundary



The information contained herein was obtained from sources deemed to be reliable. Land idTM Services makes no warranties or guarantees as to the completeness or accuracy thereof.