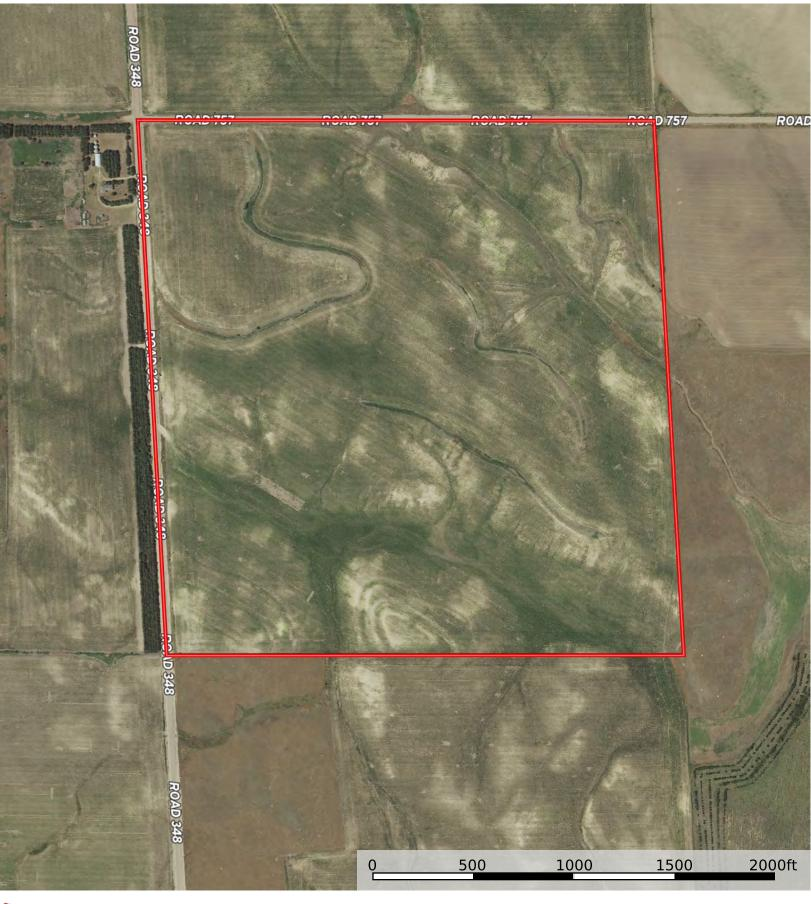
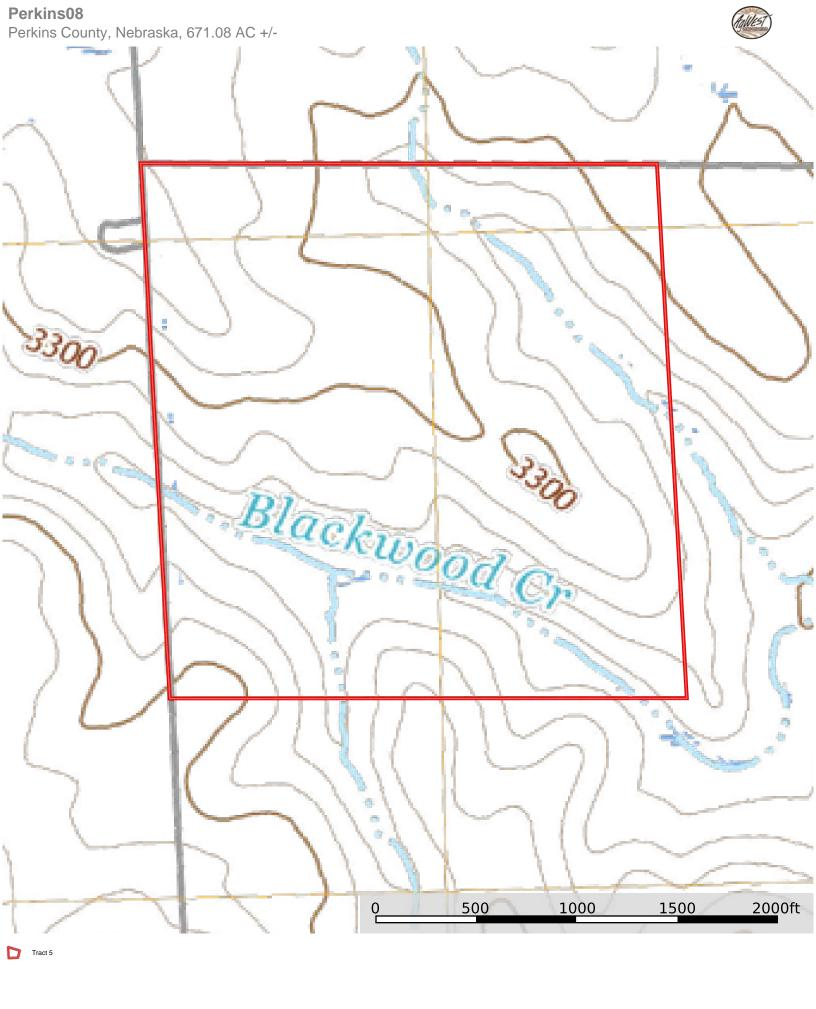
Perkins08

Perkins County, Nebraska, 671.08 AC +/-





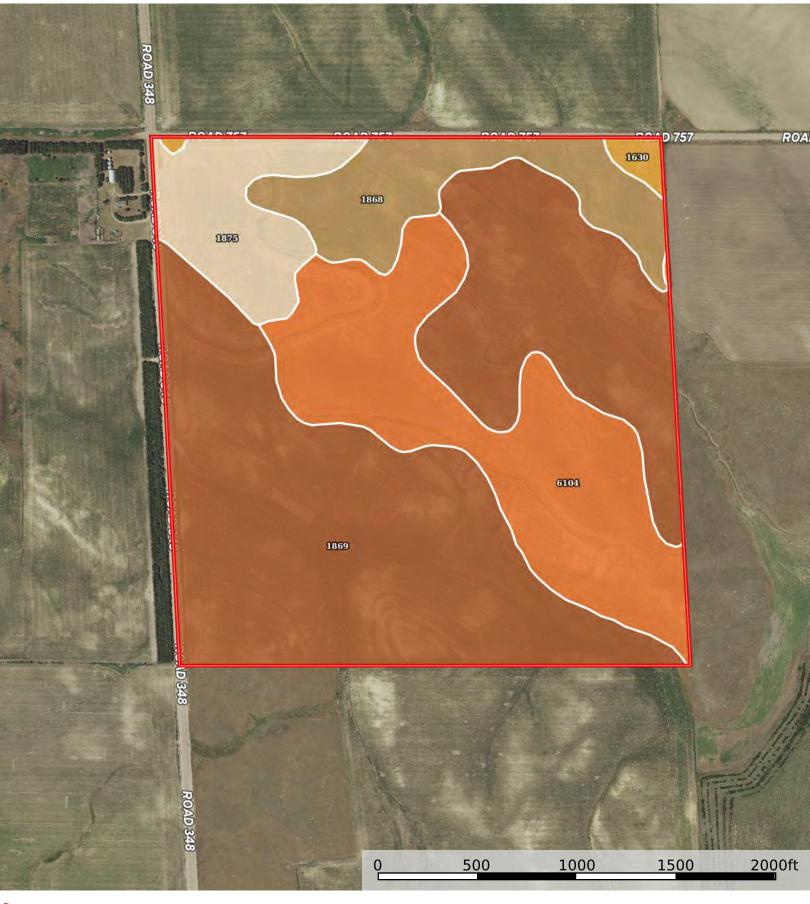




Perkins08

Perkins County, Nebraska, 671.08 AC +/-







Tract 5 157.21 ac

SOIL CODE	SOIL DESCRIPTION	ACRES	%	СРІ	NCCPI	CAP
1869	Ulysses-Sulco silt loams, 6 to 9 percent slopes, eroded	88.89	56.55	0	45	4e
6104	Sarben loamy very fine sand, 3 to 6 percent slopes	37.78	24.03	0	38	4e
1868	Ulysses-Sulco silt loams, 3 to 6 percent slopes, eroded	15.89	10.11	0	48	3e
1875	Woodly fine sandy loam, 0 to 3 percent slopes	13.08	8.32	0	49	2e
1630	Keith silt loam, 3 to 6 percent slopes, eroded	1.57	1.0	0	49	3e
TOTALS		157.2 1(*)	100%	-	44.0	3.72

(*) Total acres may differ in the second decimal compared to the sum of each acreage soil. This is due to a round error because we only show the acres of each soil with two decimal.



Perkins08-5

Perkins County, Nebraska, 157.31 AC +/-







Boundary Boundary

Perkins08-5

Perkins County, Nebraska, 157.31 AC +/-





