

COUNTY AVG(\$/AC.)

N/A

AVG NCCPI

29.0

COUNTY AVG

25.1



ECONOMIC ATTRIBUTES

Hancock County is a high tax county.
This land is in a low livestock demand area.

PHYSICAL ATTRIBUTES

Annual Precipitation: 45.72 inches Annual GDD: 3442

mapbox

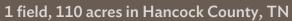
LAND USE

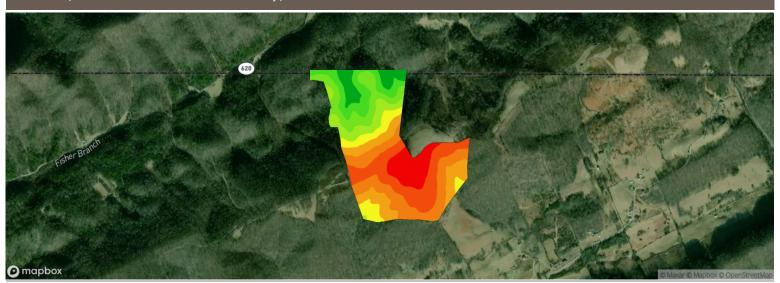
Land Use: Non-Cropland, Grass/Pasture, Developed, Cropland

	FIELD	ACRES	LATITUDE LONGITUDE	SLOPE	2022 crops	AVG NCCPI	CARBON POTENTIAL (\$)	COUNTY AVG. (\$/AC.)
all	13	110.08	36.58988 -82.95181	30.44%	90% Forest, 9% Grass/Pasture, 1% Other	29.0	\$2,479	N/A

Report: 2968878 Property Info: 1 of 1







All fields

110 ac.

Avg. Elevation

1,731.96 ft

ELEVATION RANGE	ACRES	PERCENT AREA
1,933.54 ft - 2,003.67 ft	10.74	9.76%
1,863.41 ft - 1,933.54 ft	19.85	18.03%
1,793.28 ft - 1,863.41 ft	20.48	18.6%
1,723.15 ft - 1,793.28 ft	14.17	12.87%
1,653.02 ft - 1,723.15 ft	8.28	7.52%
1,582.89 ft - 1,653.02 ft	7.76	7.05%
1,512.76 ft - 1,582.89 ft	11.77	10.69%
1,442.63 ft - 1,512.76 ft	10.36	9.41%
1,372.50 ft - 1,442.63 ft	6.68	6.07%

Report: 2968878 Elevation: 1 of 1





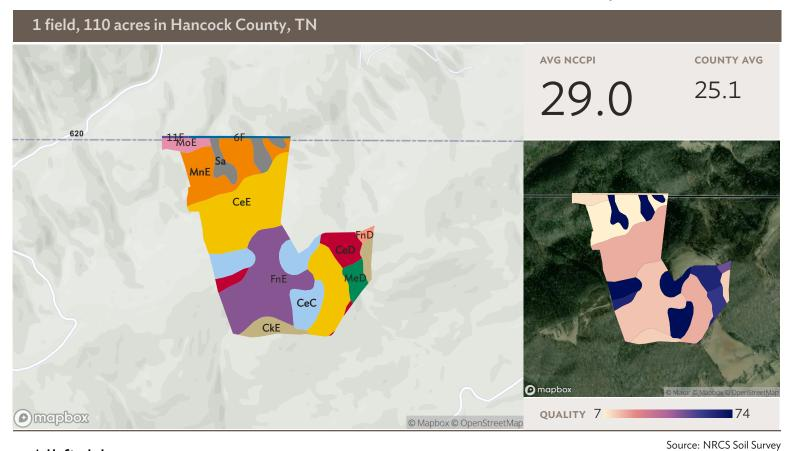
Source: Harmonized Landsat and Sentinel-2

All fields	Avg. NDVI	Date
110 ac.	86.10	07/13/2024

NDVI RANGE	ACRES	PERCENT AREA	
53.32 - 57.49	0.17	0.15%	
57.49 - 61.65	0.99	0.9%	
61.65 - 65.82	1.83	1.66%	
65.82 - 69.99	2.64	2.4%	
69.99 - 74.15	3.15	2.86%	
74.15 - 78.32	3.50	3.18%	
78.32 - 82.49	4.18	3.8%	
82.49 - 86.65	5.90	5.36%	
86.65 - 90.82	87.74	79.7%	

Report: 2968878 Vegetation: 1 of 1



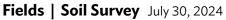


All fields

110 ac.

	SOIL	SOIL DESCRIPTION	ACRES P	PERCENTAGE OF	SOIL	NCCPI
	CODE			FIELD	CLASS	
	CeE	Claiborne silt loam, 25 to 40 percent slopes	34.27	31.1%	6	17.6
	FnE	Fullerton cherty silt loam, 20 to 35 percent slopes	22.81	20.7%	6	14.1
	MnE	Montevallo shaly silt loam, 25 to 50 percent slopes	14.57	13.2%	7	6.9
	CeC	Claiborne silt loam, 5 to 12 percent slopes	13.62	12.4%	3	75.7
•	CeD	Claiborne silt loam, 12 to 25 percent slopes	6.41	5.8%	4	65.4
	CkE	Clarksville cherty silt loam, 20 to 40 percent slopes	5.37	4.9%	7	12.4
	Sa	Sensabaugh gravelly loam	5.36	4.9%	2	73.7
	MeD	Minvale silt loam, 12 to 20 percent slopes	2.88	2.6%	4	59.6
	МоЕ	Montevallo-Talbott complex, 20 to 45 percent slopes	2.58	2.3%	7	9.8

Report: 2968878 Soil Survey: 1 of 2

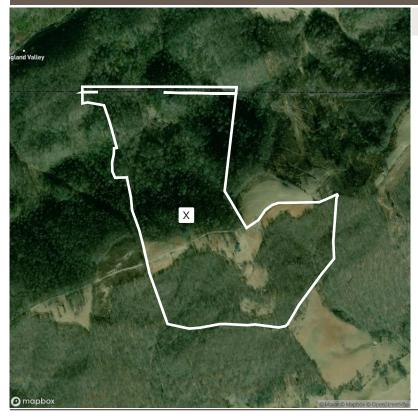





1 field, 110 acres in Hancock County, TN					
■ 6F	Berks-Westmoreland complex, 55 to 70 percent slopes	1.09	1.0%	7	11.3
■ FnD	Fullerton gravelly silt loam, 15 to 25 percent slopes	0.84	0.8%	4	49.7
■ 11F	Carbo-Rock outcrop complex, 25 to 65 percent slopes, eroded	0.29	0.3%	7	6.6
		110.08			29.0

Report: 2968878 Soil Survey: 2 of 2





Legend



SEE FIS REPORT FOR DETAILED LEGEND AND INDEX MAP FOR FIRM PANEL LAYOUT

* HIGH FLOOD RISK - areas with a 1% annual chance or greater of flooding, also referred to as base flood zones or 100-year flood zones. Classified as Special Flood Hazard Areas (SFHAs) by FEMA. MODERATE FLOOD RISK - areas in between the limits of the 1% annual and the 0.2% annual (or 500-year) flood zones. MINIMAL FLOOD RISK - areas that are above the 500-year flood zones. UNDETERMINED FLOOD RISK - areas where flood analysis has not been conducted.

Source: FEMA National Flood Hazard Layer

All fields

110 ac.

FLOOD ZONE	FLOOD RISK*	FLOOD ZONE SUBTYPE	ACRES	PERCENTAGE OF FIELD
	MINIMAL	AREA OF MINIMAL FLOOD HAZARD	110.09	100.0%
			110.09	

Report: 2968878 Flood Hazard: 1 of 1



1 field, 110 acres in Hancock County, TN All fields 110 ac. 2022 2021 2020 2019 2018 Forest 89.8% 89.9% 92.9% 94.3% 89.1% Grass/Pasture 9.3% 9.3% 6.9% 9.8% 5.3% 0.8% 0.8% 0.2% 0.4% 1.0% Other mapbox

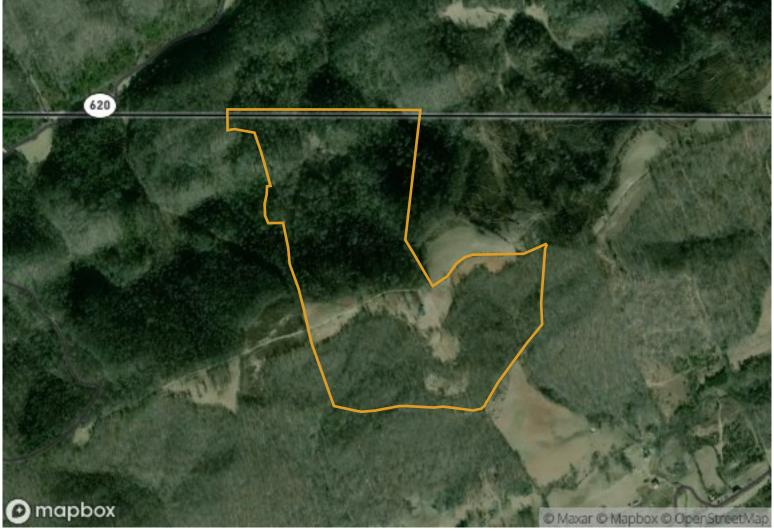
Source: NASS Cropland Data Layer

Report: 2968878 Crop History: 1 of 1



Hancock County, TN

1	FIELD	ACRES	TAX AMOUNT	ASSESSED VALUE	LOCATION	OWNER (LAST UPDATED)	OWNER ADDRESS	LEGAL DESCRIPTION
all	U	110.08	836.00	37,675.00	APN: 013 01600 000	LIVESAY, JEFFERY ALAN (01/28/2022)	150 INVERNESS DR, WINSTON SALEM, NC 27107	SALES INCLUDES PARCEL10.01
				1				



Report: 2968878 Ownership: 1 of 1



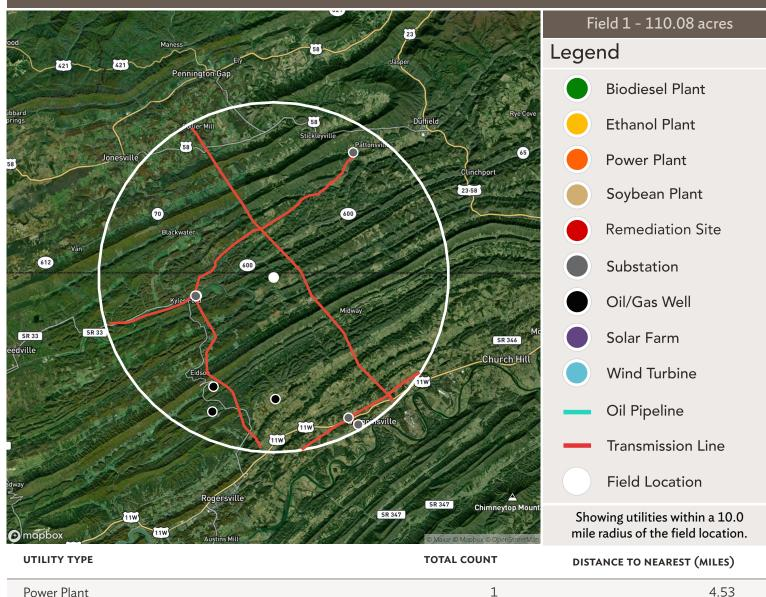
Power Plant

Substation

Oil/Gas Well

Transmission Line

1 field, 110 acres in Hancock County, TN



5

3

18

4.53

4.57

6.96

1.38