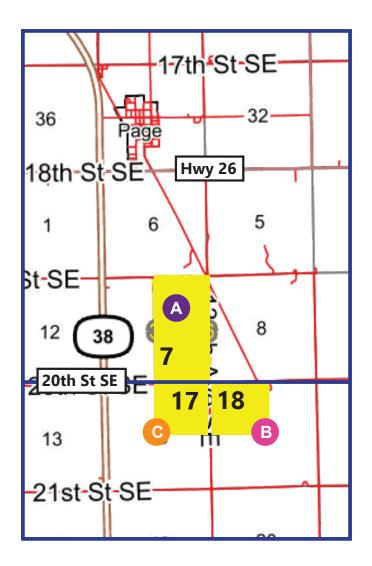


Cass County, ND Near Page, ND 632.60 +- Acres







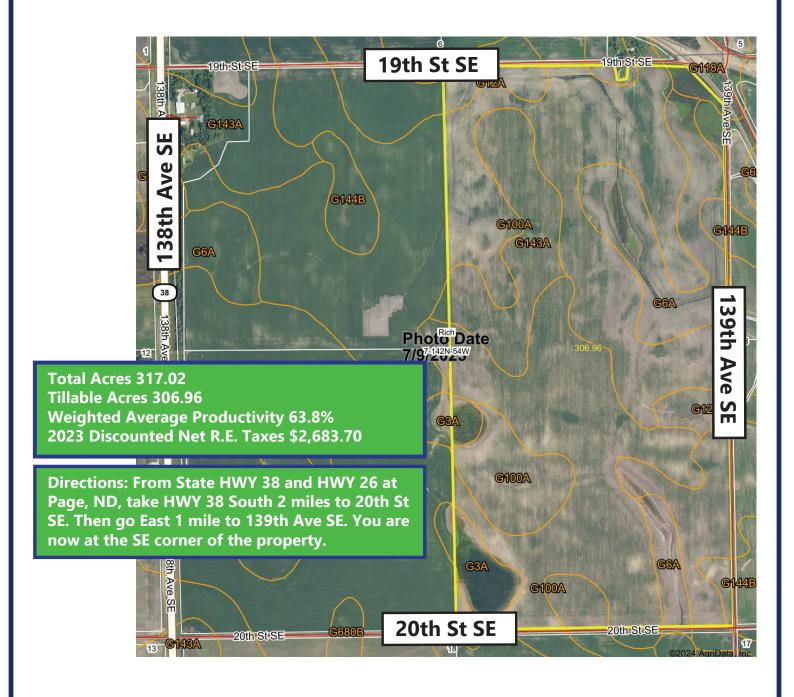
Directions:

A: From State HWY 38 and HWY 26 at Page, ND, take HWY 38 South 2 miles to 20th St SE. Then go East 1 mile to 139th Ave SE. You are now at the SE corner of the property.

B: From State HWY 38 and HWY 26 at Page, ND, go South 2 miles to 20th St SE. Then go East 1 mile to 139th Ave SE. You are now at the NE corner of the property.

C: From State HWY 38 and HWY 26, at Page, ND, go South 2 miles to 20th Street SE. Then go East 1 mile to 139th Ave SE. You are now at the NW corner of the property.

For Sale Cass County, ND Land E ¹/₂ Section 7-142-54 Less R/W Approximately 317.02 Acres +-





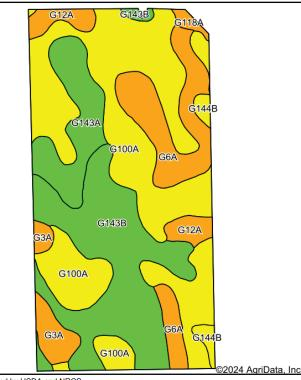
Steve D. Johnson Real Estate Broker Auctioneer License #976 701-799-5213 steve@johnsonauctionandrealty.com

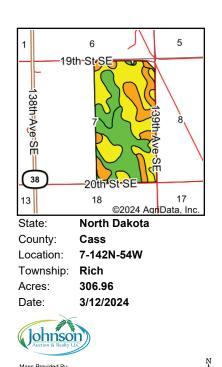


A

3137 32nd Ave S, Ste 211 | Fargo, ND 58103 www.johnsonauctionandrealty. com

For Sale Cass County, ND Land E ¹/₂ Section 7-142-54 Less R/W Approximately 317.02 Acres +-





© AgriData, Inc. 2023

Soils data provided by USDA and NRCS.

Area Symbol: ND017, Soil Area Version: 23							
Code	Soil Description	Acres	Percent of field	PI Legend	NonIrr Class *c	Productivity Index	*n NCCPI Overall
G100A	HamerlyTonka complex, 0 to 3 percent slopes	131.84	43.0%		lle	64	52
G143B	BarnesSvea loams, 3 to 6 percent slopes	78.73	25.6%		lle	75	59
G6A	Vallers loam, 0 to 1 percent slopes	38.53	12.6%		IVw	46	55
G143A	BarnesSvea loams, 0 to 3 percent slopes	28.96	9.4%		llc	85	61
G12A	Vallers, salineParnell complex, 0 to 1 percent slopes	11.46	3.7%		IVw	31	33
G3A	Parnell silty clay loam, 0 to 1 percent slopes	10.94	3.6%		Vw	25	36
G144B	BarnesBuse loams, 3 to 6 percent slopes	4.43	1.4%		llle	69	58
G118A	Vallers loam, saline, 0 to 1 percent slopes	2.07	0.7%		IVw	42	34
Weighted Average					2.46	63.8	*n 53.7

*n: The aggregation method is "Weighted Average using all components" *c: Using Capabilities Class Dominant Condition Aggregation Method

Soils data provided by USDA and NRCS.



Steve D. Johnson Real Estate Broker Auctioneer License #976 701-799-5213 steve@johnsonauctionandrealty.com

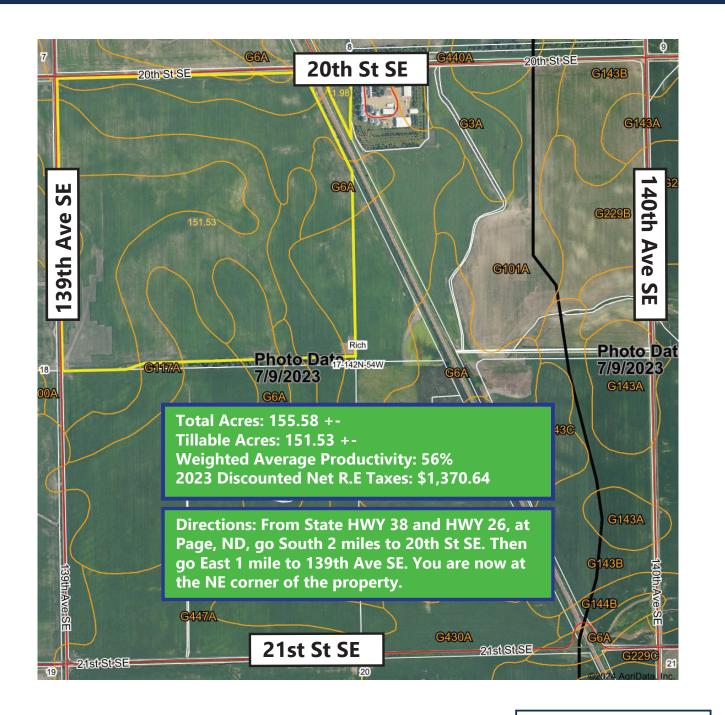
*All information contained herein is believed to be true but should be verified to the buyer's satisfaction in case of error, typographical or otherwise. ALI information is subject to change without further notice.



3137 32nd Ave S, Ste 211 | Fargo, ND 58103 www.johnsonauctionandrealty. com

Α

For Sale Cass County, ND Farm Land NW ¹⁄₄ Less R/W Section 17-142-54 Approximately 155.58 Acres +-



Steve D. Johnson Real Estate Broker Auctioneer License #976 701-799-5213 steve@johnsonauctionandrealty.com

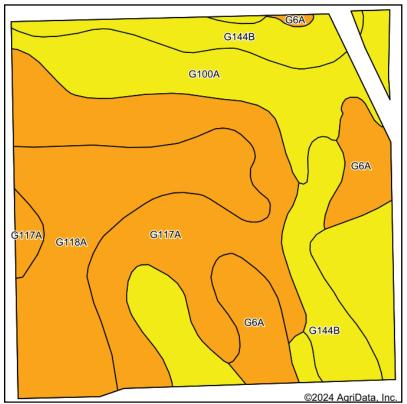
in case of error, typographical or otherwise. ALI information is subject to change without further notice

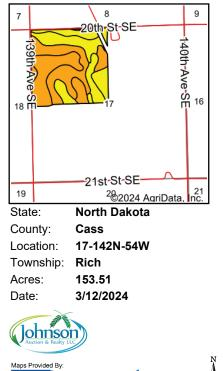


В

3137 32nd Ave S, Ste 211 | Fargo, ND 58103 www.johnsonauctionandrealty. com

For Sale Cass County, ND Farm Land NW ¼ Less R/W Section 17-142-54 Approximately 155.58 Acres +-







Soils data provided by USDA and NRCS.

Area Symbol: ND017, Soil Area Version: 23								
Code	Soil Description	Acres	Percent of field	PI Legend	NonIrr Class *c	Productivity Index	*n NCCPI Overall	
G117A	Hamerly loam, saline, 0 to 3 percent slopes	42.72	27.8%		IIIs	56	45	
G100A	HamerlyTonka complex, 0 to 3 percent slopes	42.00	27.4%		lle	64	52	
G118A	Vallers loam, saline, 0 to 1 percent slopes	33.78	22.0%		IVw	42	34	
G144B	BarnesBuse loams, 3 to 6 percent slopes	20.93	13.6%		llle	69	58	
G6A	Vallers loam, 0 to 1 percent slopes	14.08	9.2%		IVw	46	55	
Weighted Average					3.04	56	*n 47.2	

*n: The aggregation method is "Weighted Average using all components"

*c: Using Capabilities Class Dominant Condition Aggregation Method

Soils data provided by USDA and NRCS.



*All information contained herein is believed to be true but should be verified to the buyer's satisfaction in case of error, typographical or otherwise. ALl information is subject to change without further notice. **Steve D. Johnson** Real Estate Broker Auctioneer License #976 701-799-5213

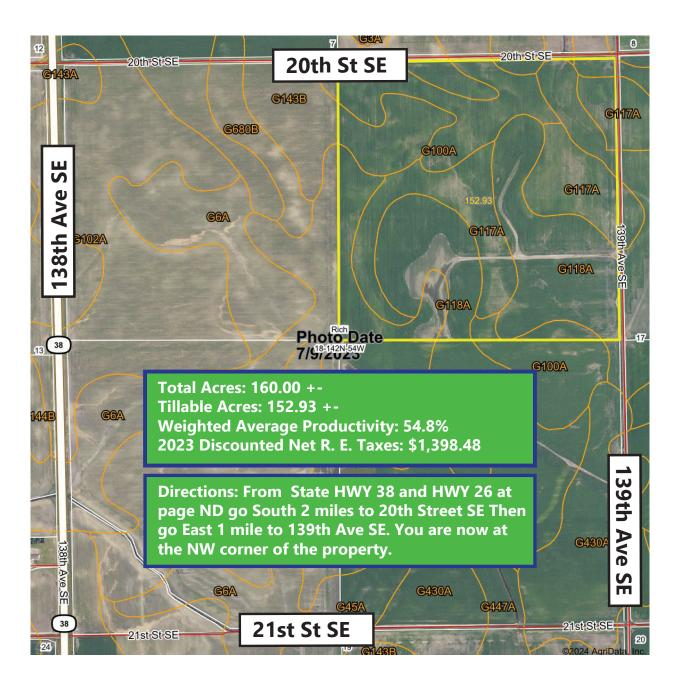
steve@johnsonauctionandrealty com



3137 32nd Ave S, Ste 211 | Fargo, ND 58103 www.johnsonauctionandrealty. com

В

For Sale Cass County, ND Farm Land NE ¼ Section 18-142-54 Approximately 160.00 Acres +-





*All information contained herein is believed to be true but should be verified to the buyer's satisfact in case of error, typographical or otherwise. ALI information is subject to change without further noti

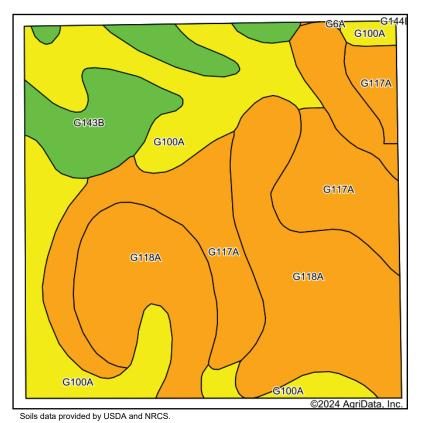
Steve D. Johnson Real Estate Broker Auctioneer License #976 701-799-5213 steve@johnsonauctionandrealty.com

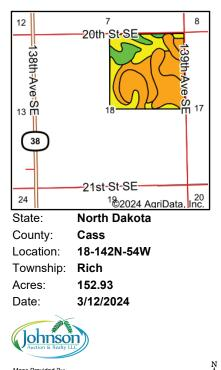


3137 32nd Ave S, Ste 211 | Fargo, ND 58103 www.johnsonauctionandrealty. com

С

For Sale Cass County, ND Farm Land NE 1/4 Section 18-142-54 Approximately 160.00 Acres +-







Area Symbol: ND017, Soil Area Version: 23							
Code	Soil Description	Acres	Percent of field	PI Legend	NonIrr Class *c	Productivity Index	*n NCCPI Overall
G118A	Vallers loam, saline, 0 to 1 percent slopes	58.76	38.4%		IVw	42	34
G100A	HamerlyTonka complex, 0 to 3 percent slopes	39.69	26.0%		lle	64	52
G117A	Hamerly loam, saline, 0 to 3 percent slopes	37.74	24.7%		IIIs	56	45
G143B	BarnesSvea loams, 3 to 6 percent slopes	16.65	10.9%		lle	75	59
G6A	Vallers loam, 0 to 1 percent slopes	0.09	0.1%		IVw	46	55
Weighted Average					3.02	54.8	*n 44.1

*n: The aggregation method is "Weighted Average using all components"

*c: Using Capabilities Class Dominant Condition Aggregation Method

Soils data provided by USDA and NRCS.

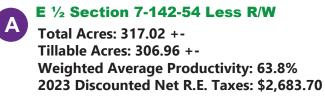


Steve D. Johnson Real Estate Broker Auctioneer License #976 701-799-5213 steve@johnsonauctionandrealty com

*All information contained herein is believed to be true but should be verified to the buyer's satisfaction in case of error, typographical or otherwise. ALI information is subject to change without further notice.



3137 32nd Ave S, Ste 211 | Fargo, ND 58103 www.johnsonauctionandrealty.com





NW 1/4 Less R/W Section 17-142-54

Total Acres: 155.58 +-Tillable Acres: 151.53 +-Weighted Average Productivity: 56% 2023 Discounted Net R.E Taxes: \$1,370.64



NE ¹/₄ Section 18-142-54

Total Acres: 160.00 +-Tillable Acres: 152.93 +-Weighted Average Productivity: 54.8% 2023 Discounted Net R. E. Taxes: \$1,398.48

Total Acres: 632.60 +-Total 2023 Discounted Net R.E. Taxes: \$5,452.82



Steve D. Johnson Real Estate Broker Auctioneer License #976 701-799-5213 steve@johnsonauctionandrealty com

3137 32nd Ave S, Ste 211 | Fargo, ND 58103 www.johnsonauctionandrealty.com



701-799-5213 steve@johnsonauctionandrealty.com

3137 32nd Ave S, Ste 211 | Fargo, ND 58103 www.johnsonauctionandrealty.com